

M3 Junction 9 Improvement

Scheme Number: TR010055

5.1 Consultation Report Appendix H - 2019 Section 48 Publicity

APFP Regulation 5(2)(q)

Planning Act 2008

Infrastructure Planning (Applications: Prescribed Forms and Procedure) Regulations 2009

Volume 5

November 2022



Infrastructure Planning

Planning Act 2008

Infrastructure Planning (Applications: Prescribed Forms and Procedure) Regulations 2009

M3 Junction 9 Improvement Development Consent Order 202[x]

5.1 CONSULTATION REPORT APPENDIX H – 2019 SECTION 48 PUBLICITY

Regulation Number:	Regulation 5(2)(q)
Planning Inspectorate Scheme	TR010055
Reference:	
Application Document Reference:	5.1
BIM Document Reference:	HE551511-VFK-LSI-X_XXXX_XX-RP-
	LE-0004
Author:	M3 Junction 9 Improvement
	Project Team, National Highways

Version	Date	Status of Version
Rev 0	November 2022	Application Submission



Appendix H – 2019 Section 48 publicity

- H.1. Section 48 Notice
- H.2. Section 48 Notice Hampshire Chronicle (27.06.2019)
- H.3. Section 48 Notice Hampshire Chronicle (04.07.2019)
- H.4. Section 48 Notice London Gazette (04.07.2019)
- H.5. Section 48 Notice The Times (04.07.2019)



H.1. Section 48 Notice



Section 48 Planning Act 2008

Regulation 4 of The Infrastructure Planning (Applications: Prescribed Forms and Procedure) Regulations 2009

Regulation 13 of The Infrastructure Planning (Environmental Impact Assessment) Regulations 2017 (as amended)

M3 Junction 9 Improvements

Notice Publicising a Proposed Application for a Development Consent Order

HIGHWAYS ENGLAND COMPANY LIMITED

of Bridge House, 1 Walnut Tree Close, Guildford, GU1 4LZ ("the Applicant") proposes to make an application ("the Application") under Section 37 of the Planning Act 2008 to the Secretary of State for Transport for a Development Consent Order.

The Application is for the proposed M3 junction 9 Improvement Scheme in Winchester, Hampshire.

The proposed improvements involve providing free-flowing road links between the M3 and the A34 both northbound and southbound with no need to enter the junction 9 roundabout to travel between the A34 and M3. The A34 southbound link will pass under the M3 with a 50mph speed limit. These changes will reduce congestion on the newly designed dumbbell road layout, helping to make journey times more reliable, improve road safety and reduce air pollution.

Existing routes for walkers, cyclists and horse riders within the scheme boundary will be maintained or upgraded as appropriate. The current path through

junction 9, which is part of the National Cycle Route Network (route 23 or NCR 23), will be upgraded to provide a safe continuous link through to Easton Lane, which gives access to Winnall and Winchester.

Development of the proposed improvements would involve utility diversions and a temporary construction compound alongside the A34.

The scheme is an Environmental Impact Assessment development ("EIA development"), as defined by The Infrastructure Planning (Environmental Impact Assessment) Regulations 2017 (as amended). An Environmental Statement will be submitted as part of the Application. A Preliminary Environmental Information Report ("PEIR") forms part of the consultation material.

Consultation on the proposals will take place from 2 July to 27 August 2019. Copies of the consultation brochure and response forms will be available free of charge from 2 July to 27 August 2019 at the following locations and times:

Deposit/display location	Address	Opening times
Winchester Discovery Centre	Jewry Street, Winchester, SO23 8SB	9am – 7pm Monday to Friday, 9am – 5pm Saturday, 11am – 3pm Sunday
Winchester Tourist Information Centre	Winchester Guildhall, High Street, Winchester SO23 9GH	10am – 5pm Monday to Saturday
Winchester City Council – Customer Services Centre	City Offices, ColebrookStreet, Winchester, SO23 9LJ	8.30am – 5pm Monday to Thursday, 8.30am – 4.30pm Friday
Kings Worthy Community Centre	Fraser Road, Kings, Worthy, SO23 7PJ	Open during specific events. Call 01962 884150 to confirm opening hours.
Winnall Community Centre	Garbett Road, Winchester SO23 0NY	Open during specific events. Call to confirm opening hours.
M3 Moto Services, Winchester	M3 between junctions 8 and 9 SO21 1PP	Open 24 hours
A34 Road Chef Services	Sutton Scotney, SO21 3JY	Open 24 hours
Tesco Extra, Winall (foyer)	Easton Lane, Winnall, SO23 7RS	Open 24 hours (Monday to Saturday) 1am – 4pm Sunday

Copies of all the consultation materials, including the PEIR and the Statement of Community Consultation ("SoCC") will also be available online free of charge from 2 July 2019 from the consultation website:

They may also be provided on request to Highways England using the following contact details:

- FREEPOST M3 Junction 9
- **0**300 123 5000

CD copies of all consultation materials can be provided free of charge. Paper copies of the scheme consultation brochure and feedback form, this Section 48 Notice and the SoCC will be supplied free of charge on request. For paper copies of any other materials, including the PEIR, a reasonable charge will need to be made to cover printing, postage and VAT at 20%, up to a maximum of £200. Please contact Highways England using the contact details above for details regarding payment methods.

Any person may comment on the proposals or otherwise respond to this notice. Responses must be received between 2 July and 27 August 2019. A consultation feedback form is available as part of the consultation materials. This will be available on the consultation website. When providing your response, please include your name and address or, if you would prefer your comments to be anonymous, your postcode only. Please also confirm the nature of your interest in the scheme.

Please supply any response:

- Online:
- By email:
- **By post**: FREEPOST M3 Junction 9

Consultation responses must be received no later than 23.59pm 27 August 2019 or, if later, 28 days from the date of this notice. Responses received after this time may not be considered. Highways England will consider and have regard to all responses when developing the Application for a Development Consent Order once consultation has closed. Responses will form the basis of a Consultation Report that will be one of the factors taken into consideration by the Secretary of State for Transport when deciding whether the Application can be accepted for examination. Therefore, in providing any comment, it should be borne in mind that the substance of it may be communicated to others as part of the Consultation Report.

Your data and privacy

Highways England adheres to the government's consultation principles, the Planning Act 2008 and the Highways Act 1980 as required and may collect personal data to help shape the development of highways schemes. Personal data collected by the project team will be processed and retained by Highways England and its appointed contractors in accordance with the Data Protection Act 2018 until the scheme is complete.

If you'd like more information about how we manage data, or a copy of our privacy notice, please contact:

If you would like further information about this notice, the consultation or the scheme, please contact the project team by using one of the contact methods provided above.

Anne-Marie Palmer Project Manager Highways England 27 June 2019



H.2. Section 48 Notice – Hampshire Chronicle (27.06.2019)



Highways England Section 48 Planning Act 2008

Regulation 4 of The Infrastructure Planning (Applications: Prescribed Forms and Procedure) Regulations 2009 Regulation 13 of The Infrastructure Planning (Environmental Impact Assessment) Regulations 2017 (as amended) M3 Junction 9 Improvements

Notice Publicising a Proposed Application for a Development Consent Order

HIGHWAYS ENGLAND COMPANY LIMITED of Bridge House, 1 Walnut Tree Close, Guildford, GU1 4LZ ("the Applicant") proposes to make an application ("the Application") under Section 37 of the Planning Act 2008 to the Secretary of State for Transport for a Development Consent Order.

The Application is for the proposed M3 junction 9 Improvement Scheme in Winchester, Hampshire.

The proposed improvements involve providing free-flowing road links between the M3 and the A34 both northbound and southbound with no need to enter the junction 9 roundabout to travel between the A34 and M3. The A34 southbound link will pass under the M3 with a 50mph speed limit. These changes will reduce congestion on the newly designed dumbbell road layout, helping to make journey times more reliable, improve road safety and reduce air pollution

Existing routes for walkers, cyclists and horse riders within the scheme boundary will be maintained or upgraded as appropriate. The current path through junction 9, which is part of the National Cycle Route Network (route 23 or NCR 23), will be upgraded to provide a safe continuous link through to Easton Lane, which gives access to Winnall and Winchester.

Development of the proposed improvements would involve utility diversions and a temporary construction compound alongside the A34.

The scheme is an Environmental Impact Assessment development ("EIA development"), as defined by The Infrastructure Planning (Environmental Impact Assessment) Regulations 2017 (as amended). An Environmental Statement will be submitted as part of the Application. A Preliminary Environmental Information Report ("PEIR") forms part of the consultation material.

Consultation on the proposals will take place from 2 July to 27 August 2019. Copies of the consultation brochure and response forms will be available free of charge from 2 July to 27 August 2019 at the following locations and times:

Deposit/display Location	Address	Opening times
Winchester Discovery Centre	Jewry Street, Winchester, SO23 8SB	9am – 7pm Monday to Friday, 9am – 5pm Saturday, 11am – 3pm Sunday
Winchester Tourist Information Centre	Winchester Guildhall, High Street, Winchester SO23 9GH	10am – 5pm Monday to Saturday
Winchester City Council – Customer Services Centre	City Offices, Colebrook Street, Winchester, SO23 9LJ	8.30am – 5pm Monday to Thursday, 8.30am - 4.30pm Friday
Kings Worthy Community Centre	Fraser Road, Kings Worthy, SO23 7PJ	Open during s eci ic events. Call to confirm open ng hours.
Winnall Community Centre	Garbett Road, Winchester SO23 0NY	Open during specific events. Call to confirm opening hours.
M3 Moto Services, Winchester	M3 between junctions 8 and 9 SO21 1PP	Open 24 hours
A34 Road Chef Services	Sutton Scotney, SO21 3JY	Open 24 hours

Copies of all the consultation materials, including the PEIR and the Statement of Community Consultation ("SoCC") will also be available

They may also be provided on request to Highways England using

0300 123 5000

CD copies of all consultation materials can be provided free of charge. Paper copies of the scheme consultation brochure and feedback form, this Section 48 Notice and the SoCC will be supplied free of charge on request. For paper copies of any other materials, including the PEIR, a reasonable charge will need to be made to cover printing, postage and VAT at 20%, up to a maximum of $\mathfrak{L}200$. Please contact Highways England using the contact details above for

details regarding payment methods.

Any person may comment on the proposals or otherwise respond to this notice. Responses must be received between 2 July and 27 August 2019. A consultation feedback form is available as part of the consultation materials. This will be available on the consultation website. When providing your response, please include your name and address or, if you would prefer your comments to be anonymous, your postcode only. Please also confirm the nature of your interest in the scheme. Please supply any response:

- Online:
- By email:
- By post: FREEPOST M3 Junction 9

Consultation responses must be received no later than 23.59pm 27 August 2019 or, if later, 28 days from the date of this notice eived after this time may not be considered.

Highways England will consider and have regard to all responses when developing the Application for a Development Consent Order once consultation has closed. Responses will form the basis of a Consultation Report that will be one of the factors taken into consideration by the Secretary of State for Transport when deciding whether the Application can be accepted for examination. Therefore, in providing any comment, it should be borne in mind that the substance of it may be communicated to others as part of the Consultation Report.

Your data and privacy

Highways England adheres to the government's consultation principles, the Planning Act 2008 and the Highways Act 1980 as required and may collect personal data to help shape the development of highways schemes. Personal data collected by the project team will be processed and retained by Highways England and its appointed contractors in accordance with the Data Protection Act 2018 until the scheme is complete.

If you'd like more information about how we manage data, or a copy of our privacy notice, please contact:

If you would like further information about this notice, the consultation or the scheme, please contact the project team by using one of the contact methods provided above

Anne-Marie Palmer Project Manager Highways England 27 June 2019

ESSO PETROLEUM COMPANY, LIMITED

SECTION 56 PLANNING ACT 2008 (AS AMENDED) ("THE 2008 ACT")
REGULATION 9, THE INFRASTRUCTURE PLANNING (APPLICATIONS: PRESCRIBED FORMS AND PROCEDURE) REGULATIONS 2009 (AS AMENDED) ("THE 2009 REGULATIONS")

REGULATION 16 OF THE INFRASTRUCTURE PLANNING (ENVIRONMENTAL IMPACT ASSESSMENT) REGULATIONS 2017 ("THE 2017 REGULATIONS") NOTICE OF ACCEPTANCE OF AN APPLICATION FOR A DEVELOPMENT CONSENT ORDER FOR THE SOUTHAMPTON TO LONDON PIPELINE PROJECT REF:

Notice is hereby given that the Secretary of State for Business, Energy & Industrial Strategy has accepted an application by Esso Petroleum Company, Limited ("Esso") of Ermyn House, Ermyn Way, Leatherhead, Surrey, KT22 8UX ("the Applicant") for a Development Consent Order ("DCO") under the 2008 Act ("the Application"). The Application was submitted by Esso to the Secretary of State c/o the Planning Inspectorate ("the Inspectorate") on Tuesday 14 May 2019 and was accepted on 11 June 2019. The reference number applied to the Application by the Inspectorate is EN070005 Esso proposes to replace 90km of its 105km underground aviation fuel pipeline that runs from Esso's Fawley Refinery near Southampton, to its West London Terminal storage facility in Hounslow. The project commences at Boorley Green in Hampshire. before travelling northeast to Alton pumping station. The route passes to the northwest of Bishop's Waltham and to the southeast of Four Marks in Hampshire. The project then continues northeast, skirting south of Fleet, through Farnborough, crossing into Surrey and skirting Frimley, before continuing through Chobham and crossing beneath the M3 and M25 motorways as well as the River Thames. The project then continues through Ashford in Surrey and terminates at the West London Terminal storage facility in Hounslow This notice outlines the main details of the Application and where a copy of the application documents can be viewed.

The proposed DCO will, amongst other things, authorise:

Proposed Works

the construction of a new pipeline, approximately 30cm in internal

diameter and approximately 97km in length, between Boorley Green in Hampshire and the West London Terminal storage facility in Hounslow:

the construction of all above ground infrastructure, including a pigging station valve pits, pipeline marking and cathodic protection cabinets;

- the creation of temporary compounds for construction works and storage purposes;
- the creation of a temporary construction area extending throughout the length of the pipeline route; the creation of permanent and
- temporary accesses from the public highway
- the temporary stopping up or diversion of certain streets, public rights of way and public footpaths crossing the pipeline route: and
- other associated development and construction activities.

The proposed DCO will also seek to authorise the permanent acquisition of land and rights in land, and the temporary possession of land required for the construction and maintenance

of the project.
The proposed project is an Environmental Impact Assessment development ("FIA development"), as defined by the 2017 Regulations. An Environmental Statement erefore accompanied the application. The application form and its accompanying documents, plans and maps are available for inspection free of charge via USB sticks and a tablet at the places listed below, until 27 July 2019. All of the venues have access to computers and internet services. A hard copy of the documents will also be available at Farnborough Library until 27 July 2019.

Copies of the documents can also be viewed online at the National Infrastructure Planning website

s://infrastructure.planninginspectorate.go v.uk/projects/south-east/southampton-to-london-pipeline-project/?ipcsection=docs). A copy of the application can also be obtained

from Esso using the contact telephone number at the foot of this notice. A USB stick containing the entire application is available free of charge. A hard copy of the application will be charged at £5,500 plus delivery costs.
Copies of individual documents could also be provided on request and a charge will be made for the cost of reproduction and delivery.

Any representations on the application to the Secretary of State must be made on the Planning Inspectorate's Registration and Relevant Representation Form which can be accessed and completed online by following

(https://infrastructure.planninginspectorate.go v uk/projects/south-east/southampton-tolondon-pipeline-project/)
If you would like to request a hard copy of the

Planning Inspectorate Registration and Relevant Representation Form, please telephone 0303 444 5000. Completed forms should be sent to the Planning Inspectorate, National Infrastructure Directorate, Temple Quay House, Temple Quay, Bristol BS1 6PN. Further details about how to register to become an Interested Party is included in the Planning Inspectorate's Advice Note 8.2. Representations submitted to the Inspectorate will be uploaded to the National Infrastructure Planning website.

The period for submitting representations to the Planning Inspectorate will start on Wednesday 26 June 2019. Representations must be received by the Planning Inspectorate by 23:59

on 27 July 2019.

Details about how the Inspectorate handles information is included on the Frequently Asked Questions page of the National Infrastructure Planning website

(https://infrastructure.planninginspectorate.go v.uk/application-process/frequently-asked

If you have any questions about the project, please contact the project team by email (info@slpproject.co.uk) or by telephone (07925 068 905).

Places application documents can be

Addlestone - Addlestone Library -Runnymede Civic Centre, Station Road, Addlestone, Surrey, KT15 2AF*

Tues - Sat (9.30am - 5pm)

Alton - Alton Library - Vicarage Hill, Alton. GU34 1HT

- Mon (9.30am 5pm)
- Tues (9.30am 7pm) Wed (9.30am 1pm)
- Thurs (9.30am 7pm)
- Fri (9.30am 5pm) Sat (9.30am - 5pm)

Ashford - Ashford Library - Church Road, Ashford TW15 2XB*

Tues - Sat (9.30am - 5pm)

Bishop's Waltham - Bishop's Waltham Library - Free Street, Bishop's Waltham, Southampton, SO32 1EE

- Tues (2pm 7pm) Wed (10am - 5pm)
- Fri (10am 5pm)
- Sat (9.30am 1pm)

Chertsey - Chertsey Library - Guildford Street, Chertsey, KT16 9BE*

- Mon (2pm 5pm)
- Tues (10am 1pm, 2pm 5pm)
- Thurs (10am 1pm, 2pm 5pm) Fri (10am 1pm, 2pm 5pm)
- Sat (10am 4pm)

Farnborough - Farnborough Library Pinehurst Roundabout, Farnborough, GU14 7JZ

- Mon (9.30am 7pm)
- Tues (9.30am 6pm)
- Wed (9.30am 6pm)
- Thurs (9.30am 6pm) Fri (9.30am - 7pm)
- Sat (9.30am 5pm) Frimley Green - Frimley Green Library -

Beech Road, Frimley Green, Camberley GU16 6LO

- Mon (1pm 5pm)
- Tues (10am 1pm, 2pm 5pm) Thurs (10am 1pm, 2pm 5pm)
- Fri (10am 1pm, 2pm 5pm)
- Sat (9.30am 4pm)

Guildford - Guildford Library -

77 North Street, Guildford, Surrey, GU1 4AL*

- Mon (9.30am 5.30pm)
- Tues (9.30am 7pm)
- Wed (9.30am 5.30pm) Thurs (9.30am - 7pm)
- Fri (9.30am 5.30pm)
- Sat (9.30am 5.00pm)

Lightwater - Lightwater Library -

83A Guildford Road, Lightwater GU18 5SB

- Tues (10am 1pm, 2pm 5pm) Wed (10am 1pm, 2pm 5pm)
- Fri (10am 1pm, 2pm 5pm)
- Sat (10am 1pm)

Shepperton - Shepperton Library - High Street, Shepperton, TW17 9AU

- Mon (2pm 5pm)
- Tues (10am 1pm, 2pm 5pm)
- Thurs (10am 1pm, 2pm 5pm) Fri (10am - 1pm, 2pm - 5pm)
- Sat (9.30am 4pm)

Staines - Staines Library - Friends Walk, Staines, TW18 4PG*

- Mon (9.30am 5.30pm)
- Tues (9.30am 7pm)
- Wed (9.30am 5.30pm)
- Thurs (9.30am 5.30pm) Fri (9.30am - 5.30pm)
- Sat (9.30am 5pm)

Stanwell - Stanwell Library - Library, Hadrian Way, Stanwell, Staines, TW19 7HF

- Mon (2pm-5pm);
- Tues (10am-1pm, 2pm-5pm); Thurs (10am-1pm, 2pm-5pm):
- Fri (10am-1pm, 2pm-5pm);
- Sat (10am-4pm)

Weybridge - Weybridge Library - Church Street, Weybridge, KT13 8DE*

- Tues - Sat (9.30am - 5pm)

incur a charge

*Access to computers and internet services may



Southampton to London Pipeline Project



H.3. Section 48 Notice – Hampshire Chronicle (04.07.2019)



Highways England Section 48 Planning Act 2008

Regulation 4 of The Infrastructure Planning (Applications: Prescribed Forms and Procedure) Regulations 2009 Regulation 13 of The Infrastructure Planning (Environmental Impact Assessment) Regulations 2017 (as amended) M3 Junction 9 Improvements

Notice Publicising a Proposed Application for a Development Consent Order

HIGHWAYS ENGLAND COMPANY LIMITED of Bridge House, 1 Walnut Tree Close, Guildford, GU1 4LZ ("the Applicant") proposes to make an application ("the Application") under Section 37 of the Planning Act 2008 to the Secretary of State for Transport for a Development Consent Order.

The Application is for the proposed M3 junction 9 Improvement Scheme in Winchester, Hampshire.

The proposed improvements involve providing free-flowing road links between the M3 and the A34 both northbound and southbound with no need to enter the junction 9 roundabout to travel between the A34 and M3. The A34 southbound link will pass under the M3 with a 50mph speed limit. These changes will reduce congestion on the newly designed dumbbell road layout, helping to make journey times more reliable, improve road safety and reduce air pollution.

Existing routes for walkers, cyclists and horse riders within the scheme boundary will be maintained or upgraded as appropriate. The current path through junction 9, which is part of the National Cycle Route Network (route 23 or NCR 23), will be upgraded to provide a safe continuous link through to Easton Lane, which gives access to Winnall and Winchester.

Development of the proposed improvements would involve utility diversions and a temporary construction compound alongside the A34.

The scheme is an Environmental Impact Assessment development ("EIA development"), as defined by The Infrastructure Planning (Environmental Impact Assessment) Regulations 2017 (as amended). An Environmental Statement will be submitted as part of the Application. A Preliminary Environmental Information Report ("PEIR") forms part of the consultation material.

Consultation on the proposals will take place from 2 July to 27 August 2019. Copies of the consultation brochure and response forms will be available free of charge from 2 July to 27 August 2019 at the following locations and times:

Denosit/diopley	Address	Onening times
Deposit/display Location	Address	Opening times
Winchester Discovery Centre	Jewry Street, Winchester, SO23 8SB	9am – 7pm Monday to Friday, 9am – 5pm Saturday, 11am – 3pm Sunday
Winchester Tourist Information Centre	Winchester Guildhall, High Street, Winchester SO23 9GH	10am – 5pm Monday to Saturday
Winchester City Council – Customer Services Centre	City Offices, Colebrook Street, Winchester, SO23 9LJ	8.30am – 5pm Monday to Thursday, 8.30am - 4.30pm Friday
Kings Worthy Community Centre	Fraser Road, Kings Worthy, SO23 7PJ	Open during s ecific events. Call to confirm open ng hours.
Winnall Community Centre	Garbett Road, Winchester SO23 0NY	Open during s ecific events. Call to confirm open.ng hours.
M3 Moto Services, Winchester	M3 between junctions 8 and 9 SO21 1PP	Open 24 hours
A34 Road Chef Services	Sutton Scotney, SO21 3JY	Open 24 hours

Copies of all the consultation materials, including the PEIR and the Statement of Community Consultation ("SoCC") will also be available online free of charge from 2 July 2019 from the consultation website:

They may also be provided on request to Highways England using the followin contact details

- FREEPOST M3 Junction 9
- 0300 123 5000

CD copies of all consultation materials can be provided free of charge. Paper copies of the scheme consultation brochure and feedback form, this Section 48 Notice and the SoCC will be supplied free of charge on request. For paper copies of any other materials, including the PEIR, a reasonable charge will need to be made to cover printing, postage and VAT at 20%, up to a maximum of £200. Please contact Highways England using the contact details above for details regarding payment methods.

Any person may comment on the proposals or otherwise respond to

this notice. Responses must be received between 2 July and 27 August 2019. A consultation feedback form is available as part of the consultation materials. This will be available on the consultation website. When providing your response, please include your name and address or, if you would prefer your comments to be anonymous, your postcode only. Please also confirm the nature of your interest in the scheme. Please supply any response:

- Online:
- By email:
- v post: FREEPOST M3 Junct on 9

Consultation responses must be received no later than 23.59pm 27 August 2019 or, if later, 28 days from the date of this notice ived after this time may not be considered.

Highways England will consider and have regard to all responses when developing the Application for a Development Consent Order once consultation has closed. Responses will form the basis of a Consultation Report that will be one of the factors taken into consideration by the Secretary of State for Transport when deciding whether the Application can be accepted for examination. Therefore in providing any comment, it should be borne in mind that the substance of it may be communicated to others as part of the Consultation Report.

Your data and privacy

Highways England adheres to the government's consultation principles, the Planning Act 2008 and the Highways Act 1980 as required and may collect personal data to help shape the development of highways schemes. Personal data collected by the project team will be processed and retained by Highways England and its appointed contractors in accordance with the Data Protection Act 2018 until the scheme is complete.

If you'd like more information about how we manage data, or a copy of our privacy notice, please contact:

If you would like further information about this notice, the consultation or the scheme, please contact the project team by using one of the contact methods provided above

Anne-Marie Palmer Project Manager Highways England 27 June 2019



WEBSITE CREATION I SEARCH MARKETING I SOCIAL MEDIA I CONTENT I VIDEO PRODUCTION I DIGITAL DISPLAY I PRINT



H.4. Section 48 Notice – London Gazette (04.07.2019)

HIGHWAYS ENGLAND

SECTION 48 PLANNING ACT 2008

REGULATION 4 OF THE INFRASTRUCTURE PLANNING (APPLICATIONS: PRESCRIBED FORMS AND PROCEDURE) REGULATIONS 2009

REGULATION 13 OF THE INFRASTRUCTURE PLANNING (ENVIRONMENTAL IMPACT ASSESSMENT) REGULATIONS 2017 (AS AMENDED)

M3 JUNCTION 9 IMPROVEMENTS
NOTICE PUBLICISING A PROPOSED APPLICATION FOR A
DEVELOPMENT CONSENT ORDER

HIGHWAYS ENGLAND COMPANY LIMITED of Bridge House, 1 Walnut Tree Close, Guildford, GU1 4LZ ("the Applicant") proposes to make an application ("the Application") under Section 37 of the Planning Act 2008 to the Secretary of State for Transport for a Development Consent Order.

The Application is for the proposed M3 junction 9 Improvement Scheme in Winchester, Hampshire.

The proposed improvements involve providing free-flowing road links between the M3 and the A34 both northbound and southbound with no need to enter the junction 9 roundabout to travel between the A34 and M3. The A34 southbound link will pass under the M3 with a 50mph speed limit. These changes will reduce congestion on the newly designed dumbbell road layout, helping to make journey times more reliable, improve road safety and reduce air pollution.

Existing routes for walkers, cyclists and horse riders within the scheme boundary will be maintained or upgraded as appropriate. The current path through junction 9, which is part of the National Cycle Route Network (route 23 or NCR 23), will be upgraded to provide a safe continuous link through to Easton Lane, which gives access to Winnall and Winchester.

Development of the proposed improvements would involve utility diversions and a temporary construction compound alongside the A34.

The scheme is an Environmental Impact Assessment development ("EIA development"), as defined by The Infrastructure Planning (Environmental Impact Assessment) Regulations 2017 (as amended). An Environmental Statement will be submitted as part of the Application. A Preliminary Environmental Information Report ("PEIR") forms part of the consultation material.

Consultation on the proposals will take place from 2 July to 27 August 2019. Copies of the consultation brochure and response forms will be available free of charge from 2 July to 27 August 2019 at the following locations and times:

Deposit/display Location	Address	Opening times
Winchester Discovery Centre	Jewry Street, Winchester, SO23 8SB	9am – 7pm Monday to Friday, 9am – 5pm Saturday, 11am – 3pm Sunday
Winchester Tourist Information Centre	Winchester Guildhall, High Street, Winchester SO23 9GH	10am – 5pm Monday to Saturday
Winchester City Council – Customer Services Centre	City Offices, Colebrook Street, Winchester, SO23 9LJ	8.30am – 5pm Monday to Thursday, 8.30am - 4.30pm Friday
Kings Worthy Community Centre	Fraser Road, Kings Worthy, SO23 7PJ	Open during specific events. Call (
Winnall Community Centre	Garbett Road, Winchester SO23 0NY	Open during specific events. Call (to confirm opening hours.
M3 Moto Services, Winchester	M3 between junctions 8 and 9 SO21 1PP	Open 24 hours
A34 Road Chef Services	Sutton Scotney, SO21 3JY	Open 24 hours
Tesco Extra, Winall (foyer)	Easton Lane, Winnall, SO23 7RS	Open 24 hours (Monday to Saturday)

1am - 4pm Sunday

Copies of all the consultation materials, including the PEIR and the Statement of Community Consultation ("SoCC") will also be available online free of charge from 2 July 2019 from the consultation website: https://highwaysengland.citizenspace.com/he/m3-junction-9-improvements-statutory-consultation.

They may also be provided on request to Highways England using the following contact details:

- FREEPOST M3 Junction 9
- 0300 123 5000

CD copies of all consultation materials can be provided free of charge. Paper copies of the scheme consultation brochure and feedback form, this Section 48 Notice and the SoCC will be supplied free of charge on request. For paper copies of any other materials, including the PEIR, a reasonable charge will need to be made to cover printing, postage and VAT at 20%, up to a maximum of £200. Please contact Highways England using the contact details above for details regarding payment methods.

Any person may comment on the proposals or otherwise respond to this notice. Responses must be received between 2 July and 27 August 2019. A consultation feedback form is available as part of the consultation materials. This will be available on the consultation website. When providing your response, please include your name and address or, if you would prefer your comments to be anonymous, your postcode only. Please also confirm the nature of your interest in the scheme.

Please supply any response:

- Online:
- By email:
- By post: FREEPOST M3 Junction 9.

Consultation responses must be received no later than 23.59pm 27 August 2019 or, if later, 28 days from the date of this notice. Responses received after this time may not be considered.

Highways England will consider and have regard to all responses when developing the Application for a Development Consent Order once consultation has closed. Responses will form the basis of a Consultation Report that will be one of the factors taken into consideration by the Secretary of State for Transport when deciding whether the Application can be accepted for examination. Therefore, in providing any comment, it should be borne in mind that the substance of it may be communicated to others as part of the Consultation Report.

Your data and privacy

Highways England adheres to the government's consultation principles, the Planning Act 2008 and the Highways Act 1980 as required and may collect personal data to help shape the development of highways schemes. Personal data collected by the project team will be processed and retained by Highways England and its appointed contractors in accordance with the Data Protection Act 2018 until the scheme is complete.

If you'd like more information about how we manage data, or a copy of our privacy notice, please contact: DataProtectionAdvice@highwaysengland.co.uk.

If you would like further information about this notice, the consultation or the scheme, please contact the project team by using one of the contact methods provided above.

Anne-Marie Palmer Project Manager Highways England 27 June 2019

(3324653)



H.5. Section 48 Notice – The Times (04.07.2019)

THE TIMES | Thursday July 4 2019 1GM

Registe

Births, Marriages and Deaths

JESUS answered, 'Everyone who drinks this water will be thirsty again, but whoever drinks the water I give them will never thirst. Indeed, the water I give them will become in them a spring of water welling up to eternal life.' The woman said to him, 'Sir, give me this water so that I won't get thirsty and have to keep coming here to draw water.' John 4.13-15 (NIV)

Births





Deaths





Memorial Services


THISTLETHWAYTE

A Memorial Service for Robin Thistlethwayte will be held at The Church of St James Without the Priory Gate, Southwick, Hampshire, at 3pm, on 14th September 2019. Please let us w if you would like to com


Legal Notices







Absent Landlord
GABRIEL LAVINE (LEVINE)
Registered Proprietor of the freehold
reversion of 22B Hangleton Drive,
Birmingham B11 2QA, whose last
known address is 22B Hangleton Drive,
Birmingham B11 2QA. If you know the
whereabouts of the registered
proprietor please contact; Gemma proprietor, please contact: Gemma Hawthorne of Judge Sykes Frixou Limited (Tel: 01227 206148/ Email: ghawthorne@jsf-law.co.uk)



A membership society (established in 1949), we offer a varied calendar of events:

- Stimulating supper talks with expert speakers (held at the National Liberal Club, Westminster)
- Visits to contemporary and historic buildings, exhibitions and theatre.
 - Social events and dining opportunities.

We welcome new members of all ages and interests.

For details of how to join us visit our website contact

Charity Appeals



Winning the War for Animals



In a war ravaged country, there are many forgotten

The life of a dog or cat in Afghanistan is a desperate one and we are their one chance. Nowzad relieves the suffering of stray and abandoned animals and is the only recognised animal shelter and clinic in the whole of Afghanistan but we need your support to help the animals with no voice but ours.



"EN The simple way to place vour announcement in The Times. Available 24 hours a day, seven days a week

Legal Notices



Highways England Section 48 Planning Act 2008

Regulation 4 of The Infrastructure Planning (Applications: Prescribed Forms and Procedure) Regulations 2009

Regulation 13 of The Infrastructure Planning (Environmental Impact Assessment) Regulations 2017 (as amended)

M3 Junction 9 Improvements

Notice Publicising a Proposed Application for a Development Consent Order

HIGHWAYS ENGLAND COMPANY LIMITED of Bridge House, 1 Walnut Tree Close, Guildford, GU1 4LZ ("the Applicant") proposes to make an application ("the Application") under Section 37 of the Planning Act 2008 to the Secretary of State for Transport for a Development Consent Order.

The Application is for the proposed M3 junction 9 Improvement Scheme in Winchester, Hampshire. The proposed improvements involve providing free-flowing road links between the M3 and the A34 both northbound and southbound with no need to enter the junction 9 roundabout to travel between the A34 and M3. The A34 southbound link will pass under the M3 with a 50mph speed limit. These changes will reduce congestion on the newly designed dumbbell road layout, helping to make journey times more reliable, improve road safety and reduce air pollution.

Existing routes for walkers, cyclists and horse riders within the scheme boundary will be maintained or upgraded as appropriate. The current path through junction 9, which is part of the National Cycle Route Network (route 23 or NCR 23), will be upgraded to provide a safe continuous link through to Easton Lane, which gives access to Winnall and Winchester

Development of the proposed improvements would involve utility diversions and a temporary construction compound alongside the A34.

The scheme is an Environmental Impact Assessment development ("EIA development"), as defined by The Infrastructure Planning (Environmental Impact Assessment) Regulations 2017 (as amended). An Environmental Statement will be submitted as part of the Application. A Preliminary Environmental Information Report ("PEIR") forms part of the consultation material.

Consultation on the proposals will take place from 2 July to 27 August 2019. Copies of the consultation brochure and response forms will be available free of charge from 2 July to 27 August 2019 at the following locations

Deposit/display Location	Address	Opening times
Winchester Discovery Centre	Jewry Street, Winchester, SO23 8SB	9am - 7pm Monday to Friday, 9am - 5pm Saturday, 11am - 3pm Sunday
Winchester Tourist Information Centre	Winchester Guildhall, High Street, Winchester SO23 9GH	10am – 5pm Monday to Saturday
Winchester City Council – Customer Services Centre	City Offices, Colebrook Street, Winchester, SO23 9LJ	8.30am – 5pm Monday to Thursday, 8.30am - 4.30pm Friday
Kings Worthy Community Centre	Fraser Road, Kings Worthy, SO23 7PJ	Open during specific events. Call to confirm opening hours.
Winnall Community Centre	Garbett Road, Winchester SO23 0NY	Open during specific events. Call to confirm opening hours.
M3 Moto Services, Winchester	M3 between junctions 8 and 9 SO21 1PP	Open 24 hours
A34 Road Chef Services	Sutton Scotney, SO21 3JY	Open 24 hours
Tesco Extra, Winall (foyer)	Easton Lane, Winnall, SO23 7RS	Open 24 hours (Monday to Saturday) 1am – 4pm Sunday

Copies of all the consultation materials, including the PEIR and the Statement of Community Consultation

They may also be provided on request to Highways England using the following contact details:

- FREEPOST M3 Junction 9

0300 123 5000

CD copies of all consultation materials can be provided free of charge. Paper copies of the scheme consultation brochure and feedback form, this Section 48 Notice and the SoCC will be supplied free of charge on request. For paper copies of any other materials, including the PEIR, a reasonable charge will need to be made to cover printing, postage and VAT at 20%, up to a maximum of £200. Please contact Highways England using the

contact details above for details regarding payment methods.

Any person may comment on the proposals or otherwise respond to this notice. Responses must be received between 2 July and 27 August 2019. A consultation feedback form is available as part of the consultation materials. This will be available on the consultation website. When providing your response, please include your name and address or, if you would prefer your comments to be anonymous, your postcode only. Please also confirm the nature of your interest in the scheme. Please supply any response:

- Online:
- By post: FREEPOST M3 Junction 9.

Consultation responses must be received no later than 23,59pm 27 August 2019 or, if later, 28 days from

the date of this notice. Responses received after this time may not be considered.

Highways England will consider and have regard to all responses when developing the Application for a Development Consent Order once consultation has closed. Responses will form the basis of a Consultation Report that will be one of the factors taken into consideration by the Secretary of State for Transport when deciding whether the Application can be accepted for examination. Therefore, in providing any comment, it should be borne in mind that the substance of it may be communicated to others as part of the Consultation Report.

Your data and privacy

Highways England adheres to the government's consultation principles, the Planning Act 2008 and the Highways Act 1980 as required and may collect personal data to help shape the development of highways schemes. Personal data collected by the project team will be processed and retained by Highways England and its appointed contractors in accordance with the Data Protection Act 2018 until the scheme is complete. If you'd like more information about how we manage data, or a copy of our privacy notice, please contact:

If you would like further information about this notice, the consultation or the scheme, please contact the project team by using one of the contact methods provided above

Anne-Marie Palmer Project Manager Highways England 27 June 2019